

Available online at www.sciencedirect.com



MARINE POLLUTION BULLETIN

Marine Pollution Bulletin xxx (2006) xxx-xxx

www.elsevier.com/locate/marpolbul

# A new methodology based on littoral community cartography dominated by macroalgae for the implementation of the European Water Framework Directive

Enric Ballesteros<sup>a,\*</sup>, Xavier Torras<sup>a</sup>, Susana Pinedo<sup>a</sup>, María García<sup>a</sup> Luisa Mangialajo<sup>a,1</sup>, Mariona de Torres<sup>b</sup>

<sup>a</sup> Centre d'Estudis Avançats de Blanes-CSIC, Acc. Cala Sant Francesc 14, 17300 Blanes, Spain <sup>b</sup> Agència Catalana de l'Aigua, Departament de Medi Ambient i Habitatge, Generalitat de Catalunya, C. Provença 204-208, 08036 Barcelona, Spain

### Abstract

Macroalgae is a biological key element for the assessment of the ecological status in coastal waters in the frame of the European Water Framework Directive (WFD, 2000/60/EC). Here we propose a methodology for monitoring water quality based on the cartography of littoral and upper-sublittoral rocky-shore communities (CARLIT, in short). With the use of spatial databases, GIS, and available information about the value of rocky-shore communities as indicators of water quality, it is possible to obtain an environmental quality index representative of the ecological status of rocky coasts. This index, which completely fulfils the requirements of the WFD, is expressed as a ratio between the observed values in the sector of shore that is being assessed and the expected value in a reference condition zone with the same substrate and coastal morphology (Ecological Quality Ratio, EQR). The application of this index to the coast of Catalonia (North-Western Mediterranean) is presented.

© 2006 Elsevier Ltd. All rights reserved.

Keywords: Littoral communities; European Water Framework Directive; Bioindicators; Cartography; Macroalgae

## 1. Introduction

The application of the European Water Framework Directive (WFD, 2000/60/EC) requires the assessment of the ecological status of coastal waters in order to implement management plans that prevent their further deterioration. The ecological status of a water body has to be evaluated based upon the status of different biological indicators (e.g. phytoplankton, macroalgae, seagrasses, benthic invertebrates) and supported by hydromorphological and physico-chemical quality elements. Also, and according to the WFD, the resulting ecological status has to be expressed as a ratio between the values of the biological elements observed by a given body of surface water and the values for these elements in a site with no, or very minor, disturbance from human activities (reference conditions).

Several marine benthic groups have been successfully used as indicators of stress and pollution. Macroinvertebrates living in soft-bottom benthic communities are the most frequently used group in impact and monitoring studies (e.g. Pearson and Rosenberg, 1978; Rygg, 1985; Ros and Cardell, 1991; Dauer, 1993) and several biotic indices using soft-bottom benthos have been proposed (e.g. Majeed, 1987; Grall and Glémarec, 1997) and used or adapted to comply with the requirements of the WFD (Borja et al., 2000; Simboura and Zenetos, 2002; Rosenberg et al., 2004).

Benthic macrophytes are also good indicators of water quality (e.g. Borowitzka, 1972; Munda, 1974; Littler and Murray, 1975; Belsher, 1977; Levine, 1984; Gorostiaga and Díez, 1996; Díez et al., 1999). Attached algae, because of their sedentary condition, integrate the effects of

<sup>&</sup>lt;sup>\*</sup> Corresponding author. Tel.: +34 972336101; fax: +34 972337806. *E-mail address:* kike@ceab.csic.es (E. Ballesteros).

<sup>&</sup>lt;sup>1</sup> Present address: Dip.Te.Ris, Università degli Studi di Genova, C.[so] Europa 26, 16132 Genova, Italy.

<sup>0025-326</sup>X/\$ - see front matter @ 2006 Elsevier Ltd. All rights reserved. doi:10.1016/j.marpolbul.2006.08.038

long-term exposure to nutrients or other pollutants resulting in a decrease or even disappearance of the most sensitive species and its replacement by highly resistant. thionitrophilic or opportunistic species (Murray and Littler, 1978). Therefore, the study of macroalgal communities has been considered useful in order to analyze changes in water quality (Fairweather, 1990) and "macroalgae" is, in fact, one of the key biological elements to be considered in the determination of the ecological quality status of any given coastal water body in the framework of the WFD. However, despite the relatively ancient existing knowledge on the impact of pollution in the structure of algal-dominated communities, there has been little tradition among phycologists to propose biotic indices based on macroalgae. One exception is the rhodophyta/phaeophyta mean Ratio Index that displays strong changes in relation to water quality (Cormaci et al., 1985; Giaccone, 1991; Cormaci and Furnari, 1991; Giaccone and Catra, 2004; Tunesi, 2004). Another exception is the ecological evaluation index (EEI), recently proposed by Orfanidis et al. (2001), which was designed to estimate the ecological status of transitional and coastal waters under the requirements of the WFD.

Algal-dominated littoral and upper-sublittoral communities developing in rocky shores are severely affected by urban and industrial effluents (Bellan and Bellan-Santini, 1972; Belsher and Boudouresque, 1976). Evidences on the effects of industrial and waste water discharges have been reported for the Fucophyceae (Bellan-Santini, 1968; Arnoux and Bellan-Santini, 1972; Chryssovergis and Panayotidis, 1995; Soltan et al., 2001) and other algae (Belsher, 1977; Terlizzi et al., 2002) highlighting different sensitivity levels for different macroalgal groups.

Most studies dealing with biological indicators in aquatic ecosystems need the collection of small samples that are supposed to represent more or less wide areas or long stretches of shore. Sorting, identifying and quantifying these samples are very time-consuming tasks and need a lot of people and good taxonomical skills. Representativeness and time-consumption are central issues in monitoring designs and they are hardly overcome when working in communities thriving in soft-bottoms or in the water column. However, most macroalgal communities are easily identifiable in the field with easy-to-acquire expertise and, therefore, allow the monitoring of wide areas with relatively low effort. Moreover, the incorporation of Geographical Information Systems (GIS) methodology in habitat and community cartography provides a powerful tool to analyse and represent the data obtained with great accuracy. In fact, cartography of littoral and upper-sublittoral species or communities has been already used in Mediterranean Marine Protected Areas (MPAs) to represent the distribution/abundance of several communities/species as a start for monitoring long-term changes related to anthropogenic disturbances (Bianconi et al., 1987; Meinesz et al., 1999, 2001; Soltan, 2001; Mangialajo et al., 2003; Cottalorda et al., 2004; Mangialajo, 2005).

Here, we describe a methodology aimed at using the cartography of littoral and upper-sublittoral benthic communities as an approach to the use of macroalgae as a key biological quality element for the assessment of the ecological status in coastal waters in the frame of the European Water Framework Directive. This methodology (CARLIT, in short) combines community cartography and available information about the value of the communities as indicators of water quality, using GIS technology, to provide an index that fulfils the requirements of the abovementioned Directive: it takes into account sites in reference conditions and it is expressed as a numerical value ranging between zero and one. We report the application of this methodology to the coast of Catalonia (North-Western Mediterranean), which is presented as a case study.

# 2. Method description

The sampling survey consists in a run of the entire coast to be assessed with a small boat kept as close as possible to the shoreline. Littoral and upper-sublittoral communities (or combination of communities) are identified and directly annotated in a graphic display (aerial photographs, nautical carts or orto-photographs). This graphic support has to be of an appropriate scale (in our case the scale was of 1:10,000 or 1:5,000, smaller enough to differentiate the shorter sector length to be cartographied) and suitable to be used in the field. The final result is a partition of the rocky shoreline in several sectors, each one characterized by a community category (corresponding to a single community or combination of communities) (Table 1). Sedimentary shores are usually not considered – with the exception of extremely sheltered environments and coastal lagoons where both seagrasses and certain species of seaweeds can be abundant - because they are most of the times devoid of any apparent animal or vegetal coverage. Highly human-modified water bodies such as the inner part of harbours and marinas are not sampled, as they do not reflect the environmental quality of the adjacent coast.

We have chosen the Catalan coast (North-Western Mediterranean) as a case study. Catalonia displays a high morphological coastal heterogeneity as well as a high diversity of land and coastal uses (Agència Catalana de l'Aigua, 2005), thus being an excellent region to validate the performance of new environmental monitoring methodologies. The Catalan coast is divided into several water bodies according to their typologies (Vincent et al., 2002) and their anthropogenic pressures and resulting environmental impacts (Agència Catalana de l'Aigua, 2005) (Fig. 1).

Sampling was performed along the totality of the rocky shores present in the Catalan coast, which represents about 43% of the entire coast (402 km at a scale of 1:5,000). The length of each measured sector was at least of 50 m smoothed to the path of the small boat used at a distance of about 3 m of the shoreline. Sampling was performed in the shortest possible period of time in order to reduce the effect of the great seasonal variability associated to

# **ARTICLE IN PRESS**

#### E. Ballesteros et al. | Marine Pollution Bulletin xxx (2006) xxx-xxx

l able l		
Summarized description and sensitivity	y levels of the main communit	y categories distinguished in the monitored coasts

T. 1.1. 1

Category	Description	Sensitivity level
Cystoseira mediterranea 5	Continuous belt of C. mediterranealstricta	20
Cystoseira crinita	Populations of C. crinita	20
Cystoseira balearica	Populations of C. balearica	20
Cystoseira sheltered	Populations of Cystoseira foeniculacealbarbatalspinosa v. tenuior/compressav.pustulata	20
Posidonia reef	Barrier and fringing reefs of Posidonia oceanica	20
Cymodocea nodosa	Cymodocea nodosa meadows	20
Zostera noltii	Zostera noltii meadows	20
Frottoir	Build-ups of Lithophyllum byssoides	20
Cystoseira mediterranea 4	Almost continuous belt of C. mediterranealstricta	19
Cystoseira mediterranea 3	Abundant patches of dense stands of C. mediterranealstricta	15
Cystoseira mediterranea 2	Abundant scattered plants of C. mediterranealstricta	12
Cystoseira compressa	Populations of C. compressa v. compressa	12
Cystoseira mediterranea 1	Rare scattered plants of C. mediterranealstricta	10
Corallina	Belt of Corallina elongata without Cystoseira	8
Haliptilon	Belt of Haliptilon virgatum, without Cystoseira	8
Mytilus	Mussel (Mytilus galloprovincialis) beds, without Cystoseira	6
Encrusting corallines	Belt of Lithophyllum incrustans, Neogoniolithon brassica-florida and other encrusting corallines	6
Green algae	Upper sublittoral belts of Ulva and Cladophora	3
Blue greens	Communities dominated by Cyanobacteria and Derbesia tenuissima	1

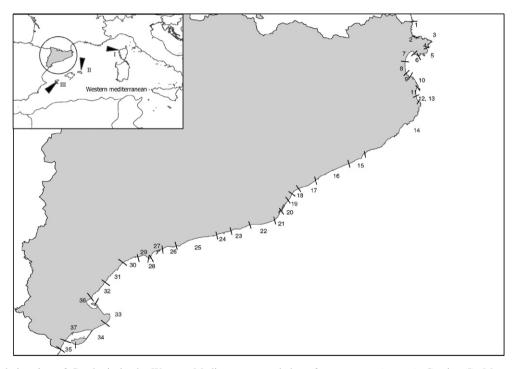


Fig. 1. Geographical situation of Catalonia in the Western Mediterranean and the reference zones (arrows): Corsica (I), Menorca (II) and Eivissa-Formentera (III). The coast of Catalonia is divided into 37 water bodies delimited according to their typology and anthropogenic pressures and impacts.

the littoral communities used as indicators (Ballesteros, 1989, 1991). The best period to carry on this kind of study in the North-western Mediterranean is spring (from April to June), but this may vary when considering other geographical areas.

The presence and the abundance of several littoral and sublittoral communities respond to the natural geomorphological variability of the coastal environment (Ballesteros, 1992) and it is not only determined by water quality or anthropogenic disturbances. Thus, geomorphological factors mostly influencing the establishment and the development of the littoral and upper-sublittoral communities were defined in each resulting sector of coastline. Each geomorphological factor considered is partitioned into several categories, i.e. geomorphological categories (Table 2).

Information obtained both about community categories distribution and geomorphological variables is transcribed into a geo-referenced graphical support (e.g. orto-photographs), on a Geographical Information System (GIS). The coastline generated over this graphical support can

4

Table 2

Geomorphological	variables and	categories	distinguished	for every sector
of coast				

Geomorphological factors	Levels
Coastline morphology	High continuous coast Low continuous coast Metric blocks Decimetric blocks
Substrate constitution	Calcareous Metamorphic rock Granite Sandstone Conglomerate
Coastline slope	Horizontal Sub-vertical Vertical Overhanging
Coastline orientation	North Northeast East Southeast South Southwest West Northwest
Natural or artificial	
Degree of wave exposure (perpendicular distance to the nearest coast)	0–500 m 500–1000 m >1000 m Island

show strong changes from one year to another (due to the building of new harbours or jetties, dredging, beach regeneration), and, thus, has to be regularly updated. The coastline is divided into the sectors defined during the sampling survey. Every single sector of the coast is characterized by the community category and the different geomorphological features.

Sensitivity levels regarding the vulnerability and the resistance of communities to environmental stress related to water quality are assigned to each community category based on previous knowledge. Information about the sensitivity levels of Mediterranean littoral and upper-sublittoral communities has been obtained from expert judgement and from the numerous available publications and reports on this subject (e.g. Bellan-Santini, 1968; Golubic, 1970; Belsher, 1977; Ballesteros et al., 1984; Boudour-esque, 1985; Rodríguez-Prieto and Polo, 1996; Rodríguez-Prieto et al., 1997; Panayotidis et al., 1999; Soltan et al., 2001; Pinedo et al., in press). A scale from 1 to 20, with values increasing from low to high sensitivity levels, is established in our case study (Table 1), but it is possible to use any other scale.

A first environmental quality assessment of any stretch of coastline (i.e. corresponding to a water body or whatever) can be calculated as

$$\mathrm{EQ} = \frac{\sum \left(l_i * \mathrm{SL}_i\right)}{\sum l_i}$$

where

- EQ environmental quality of a particular stretch of coastline,
- $l_i$  length of the coastline occupied by the community category i,
- SL<sub>i</sub> sensitivity level of the community category *i*.

The Water Framework Directive states that the results of the classification systems shall be expressed as ecological quality ratios (EQR) for the purposes of classification of ecological status. These ratios represent the relationship between the values of the biological parameters observed for a given water body and the values for these parameters in the reference conditions applicable to that body. The ratio is therefore expressed as a numerical value between zero and one, with high ecological status represented by values close to one and bad ecological status by values close to zero:

$$EQR = \frac{Observed values of biological parameters}{Reference values of the biological parameters}$$

In our approach three undisturbed (or with only very minor disturbances) sites were selected for deriving reference conditions and they were chosen in order to represent the whole Western Mediterranean coasts, Alboran Sea excluded. One site is located in Corsica (coastal front of the Regional Natural Park of Corsica) and two in the Balearic Islands (MPA of North Minorca and MPA of Eivissa and Formentera) (Fig. 1). These sites cover a wide range of coastal geomorphologies, from different geological origins (volcanic, granite, calcareous, metamorphic) to different wave exposures and coastal morphologies. The reference sites were surveyed and cartographied following the methodology described above.

Combining the six geomorphological variables used (see Table 2) for the three reference sites we obtained 174 different real situations, corresponding to sites characterized by one unique combination of geomorphological categories (e.g. high continuous coast, calcareous, vertical, north, natural, island). A non-metric multidimensional scaling (MDS) analysis (Clarke and Warwick, 1994) was performed regarding all these 174 different situations and the percentage of coast occupied by each community category for each situation, in order to assess which are the most relevant geomorphological situations to be taken into account.

Results of this MDS analysis shows that "Coastline morphology" (Fig. 2) and "natural/artificial" (fig. 3) are the most important variables determining the community categories found in the reference sites. The combination of these variables permits to define six different "geomorphological relevant situations" (GRS) (Table 3). The values of EQ are calculated for each one of these GRS situations taking into account all the sectors of coast belonging to each GRS present in the three reference sites. The




Fig. 2. MDS analysis: distribution of the 174 different situations resulting from all the available combinations of the geomorphological variables considered in reference sites according to the percentage of coast occupied by each community category for each situation. High coast, low coast + metric blocks and decimetric blocks are indicated with different symbols.

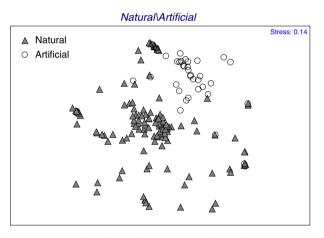


Fig. 3. MDS analysis: distribution of the 174 different situations resulting from all the available combinations of the geomorphological categories considered in reference sites according to the percentage of coast occupied by each community category for each situation. Natural and artificial substrates are indicated with different symbols.

Table 3

Ecological quality values  $(EQ_i)$  calculated for the six geomorphological relevant situations in reference conditions

Geomorphological relevant situation ( <i>i</i> )	Coastal morphology	N/A	EQ <sub>i</sub>
1	Decimetric blocks	Artificial	12.1
2	Low coast	Artificial	11.9
3	High coast	Artificial	8.0
4	Decimetric blocks	Natural	12.2
5	Low coast	Natural	16.6
6	High coast	Natural	15.3

obtained values of EQ are, thus, considered to be the highest possible for each GRS.

#### Table 4

Correspondence between ecological quality ratios (EQR) intervals and ecological status (ES) classes according to expert judgement of our data and the normative definitions of the classes in the WFD

EQR	Ecological status (ES)
>0.75-1	High
>0.60-0.75	Good
>0.40-0.60	Moderate
>0.25-0.40	Poor
0-0.25	Bad

The EQR of every sector of coast is thus calculated as the quotient between the EQ obtained at the study site and the EQ obtained in the reference sites corresponding to the same "geomorphological relevant situation".

Therefore, the EQR of a coast is calculated according to the following formula:

$$EQR = \frac{\sum \frac{EQ_{ssi} * l}{EQ_{rsi}}}{\sum l_i}$$

where

i

situation,

 $EQ_{ssi}$  EQ in the study site for the situation *i*,

 $EQ_{rsi}$  EQ in the reference sites for the situation *i*,

 $l_i$  Coastal length in the study coast for the situation *i*.

The EQR value ranges from 0 to 1. According to the WFD, water bodies have to be classified into five ecological status (ES) classes as defined in Annex V of the WFD, ranging from high ecological status to bad ecological status. The settings of the boundaries in the EQR values corresponding to different ecological status classes must align with the normative definitions of the classes in the Directive and shall be established through the intercalibration exercise (Vincent et al., 2002). In a first approach, and according to our data, we propose the correspondence between EQR and Ecological Status Classes as reported in Table 4.

# 3. Case study

This methodology has been applied to the Catalan coast every year since 1999. The geomorphological variables of the different sectors of the Catalan coast were evaluated in 2001, together with the geomorphological and community cartography of the reference sites. Here we present the results corresponding to the monitoring of May 2005.

The Catalan coast is divided into 37 water bodies (WB) defined according to their typology and their anthropogenic pressures and impacts (Fig. 1; Agència Catalana de l'Aigua, 2005), as proposes the WFD (for details see Vincent et al., 2002; Borja et al., 2004). Two water bodies do not correspond to coastal but transitional waters (WB 36 and 37). Furthermore, only two of the remaining water bodies (WB 33 and 34) are completely devoid of rocky

shores and, therefore, most areas of the Catalan coast can be evaluated by the CARLIT methodology. According to the results presented in Table 5 and Fig. 4, the Catalan coast can be divided into four different zones. The northern coast (WB 1 to 14) has mostly a good to high ecological status, with the exception of two bays affected by the runoff of four river mouths. Most of the central coast (WB 15 to 25) has a poor to moderate ecological status (with one water body, situated very close to the city of Barcelona, with a good status). The southern coast (WB 26 to 31) mainly has a good ecological status. The southern-most coast (WB 32 to 37) is highly influenced by the Ebro river and it is, therefore, mainly sandy; however the reduced rocky areas are mostly classified as having a good to moderate ecological status.

Table 5

Ecological quality ratio (EQR) and ecological status (ES) corresponding to every water body from Catalonia for the year 2005

Water body	Water body name	EQR	ES
code	-		
1	Portbou-Llancà	0.85	High
2	Badia de Port de la Selva	0.71	Good
3	Cap de Creus	0.68	Good
4	Badia de Cadaqués	0.43	Moderate
5	Cap Nofeu	0.88	High
6	Canyelles	0.90	High
7	Roses-Castelló d'Empúries	0.55	Moderate
8	Sant Pere Pescador-Fluvià	0.59	Moderate
9	L'Escala	0.65	Good
10	Montgrí	0.86	High
11	Torroella de Montgrí-el Ter	0.51	Moderate
12	Pals-Sa Riera	0.27	Poor
13	Sa Riera	0.27	Poor
14	Begur-Blanes	0.98	High
15	Blanes-Pineda de mar	0.66	Good
16	Pineda de Mar-Mataró	0.59	Moderate
17	Mataró-Montgat	0.54	Moderate
18	Montgat-Badalona	0.48	Moderate
19	Sant Adrià del Besós	0.46	Moderate
20	Barcelona	0.57	Moderate
21	Llobregat	0.39	Poor
22	El Prat de Llobregat-	0.25	Poor
	Castelldefels		
23	Sitges	0.53	Moderate
24	Vilanova i la Geltrú	0.49	Moderate
25	Cubelles-Altafulla	0.57	Moderate
26	Tarragona Nord	0.72	Good
27	Tarragona-Vila-seca	0.46	Moderate
28	Cap de Salou	0.62	Good
29	Salou-Cambrils	0.49	Moderate
30	Cambrils-Mont-roig del	0.66	Good
	Camp		
31	Vandellós i l'Hospitalet de	0.74	Good
	l'Infant		
32	L'Ametlla de Mar	0.63	Good
33	Delta Nord	_	Not evaluated
34	Delta Sud	_	Not evaluated
35	Alcanar	0.56	Moderate
36	Badia del Fangar	-	Transitional
			waters
37	Badia dels Alfacs	_	Transitional
			waters

When considering the Catalan coast as a whole and evaluating coastal sectors that correspond to the different municipalities we obtain that 41.8% of the coast is in High condition, 32.7% is in Good condition, 23.5% is in moderate condition and 1.9% is in Poor condition. Only 0.04% of the rocky coast is qualified as being in Bad condition. It is necessary to remain here that the inner parts of harbours and marinas have not been considered as they are included in the category of highly modified water bodies and they do not represent the ecological quality of the open waters. However, some of the communities developing in such areas are dominated by blue green algae and, therefore, they could be assessed as being in Bad ecological quality.

# 4. Discussion

As a monitoring tool, the CARLIT methodology shows many advantages over methodologies involving sample collection. Above all it is a non-destructive methodology, which is important if we take into account that most *Cystoseira* species (and other seaweeds of the order Fucales which dominate the intertidal zone in most temperate to subtropical areas) are very sensitive and vulnerable to natural or anthropogenic disturbances and have very slow recovery rates (Thibaut et al., 2005; Arévalo et al., in press).

The absence of samples implies lack of laboratory work, which allows a quick processing of the data and reduces the total cost of monitoring. However, the development of the GIS with the introduction of the whole set of geomorphological data is a very slow process, but once the GIS is created it can be used from year to year with small modifications. Thus, EQR values and the final assessment of the ecological status, are quickly and easily achieved once the GIS is developed and the field monitoring performed.

The littoral environment displays a high physical and biological heterogeneity. The selection of one to few specific stations (with one or a few samples each) to assess the ecological quality of a water body that can spread over several tens of km of rocky shore has a substantial risk of not being representative. The CARLIT methodology lessens or completely obviates this risk because all (or a great section) of the shore is monitored and the variability of the macroalgal populations associated to physical or other environmental variables is integrated for each water body. Furthermore, the continuous monitoring of the coastline allows the location of small sewage outfalls and other environmental problems at a reduced scale, which is extremely important in the establishment of accurate management plans.

The CARLIT methodology major limitation is that it cannot assess shorelines which are completely sandy, even if there are rocky bottoms in the lower sublittoral or offshore that are suitable for macroalgal growth. Furthermore, the assessment of coastlines with low percentages

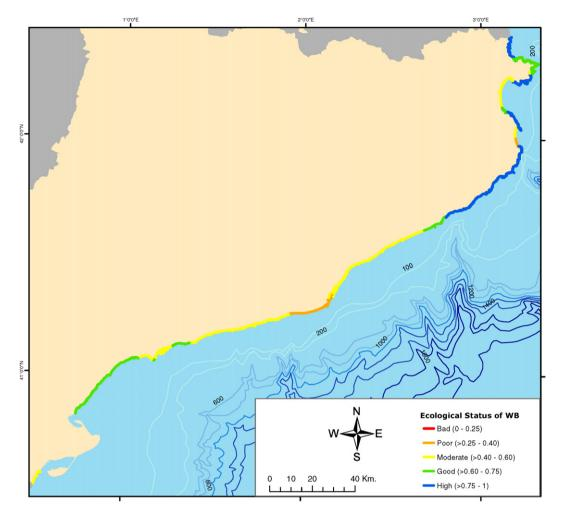


Fig. 4. Cartographical representation of the Ecological Status of the different water bodies present in the Catalan coast in 2005.

of rocky shores may be undervalued due to the lower structural complexity of their upper-sublittoral macroalgal stands, which often lack of extensive *Cystoseira* assemblages (authors, pers. obs.).

Another possible objection is that the CARLIT methodology only takes into account the algal assemblages present in a narrow belt in the limit between the littoral and sublittoral zone, ignoring the much more extensive sublittoral assemblages. However, in some aspects this drawback can be considered as an advantage because littoral communities are more prone to be affected by several pollutants that, together with the desalinated water plume, flow near the sea suface (Soltan et al., 2001). Moreover, sublittoral stands are strongly affected by anthropogenic factors other than water pollution, such as over-fishing and its cascading effects (Sala et al., 1998) or, even, global hydrological changes (Alongi et al., 2004; Serio et al., 2006) that can mask or interfere with the effects of pollution.

The choice of reference sites and sensitivity levels for each community category can be changed according to the Mediterranean region that is being assessed, always taking into consideration the available information on species and communities and expert judgement for each region. It is also important to stress that, especially in regions with very long coastlines, it is not necessary to monitor the entire coastline but randomly chosen representative subsectors of the coast for each water body.

Several studies have reported outstanding vegetation changes in the intertidal zone along environmental pollution gradients (e.g. Littler and Murray, 1975; Murray and Littler, 1978; Fairweather, 1990; López Gappa et al., 1993; Díez et al., 1999) and we are confident that CARLIT methodology can be applied to other seas. However, its application will require several transformations, such as the sampling method (terrestrial or aerial), or the communities to be evaluated and their sensitivity levels.

The assessment of the ecological status of the water bodies from the Catalan coast with the CARLIT methodology closely agrees with the results obtained in the same coast by Pinedo et al., in press using samples collected in the upper-sublittoral zone, multivariate analytical methods to detect environmental quality gradients, and expert judgement to establish the ecological status classification. The northern coast, with mostly a good to high ecological status, has tourism as the main economical sector, with low industrial development, agriculture based on irrigated

crops, and a high percentage of land covered by Mediterranean forests (Agència Catalana de l'Aigua, 2005). The central coast, with poor to moderate ecological status, is mainly composed by urban and industrial land, with vinevards as the main crop in some areas (Pinedo et al., in press). The southern coast, with a good ecological status, is mainly occupied by Mediterranean crops not requiring irrigation, tourism being an emergent economical sector (Agència Catalana de l'Aigua, 2005). Finally, the southern-most coast, with a moderate ecological status, is mainly affected by the runoff of the Ebro river, whose waters drain most of the northeastern Iberian Peninsula from the forested mountains of the Central Pyrenees to irrigated crops from the lower Ebro basin; it also has moderate industrial development in its lower part (Agència Catalana de l'Aigua, 2005). Therefore, results obtained by the application of the CARLIT methodology in Catalonia are in agreement with results obtained by usual rocky shore sampling methodologies and the anthropogenic impacts and pressures of each sector of coast evaluated. Application of the CARLIT methodology to other Mediterranean areas is highly recommended in the frame of the European WFD in order to properly evaluate its helpfulness and shortages.

# Acknowledgements

This study has been financially supported by the "Agència Catalana de l'Aigua" (Departament de Medi Ambient i Habitatge, Generalitat de Catalunya). One of the authors (SP) has been supported by a research contract from the CSIC in the I3P program funded by the European Social Fund. Sampling permissions for the reference zones were kindly obtained from the "Direcció General de Pesca i Cultius Marins" (Govern de les Illes Balears) and the "Reserve Marine de Scandola" (Parc Naturel Régional de Corse). Thanks are also due to Boris Weitzmann, Maria Paola Satta and Paula López for their help in field missions.

#### References

- Agència Catalana de l'Aigua, 2005. Caracterització de masses d'aigua i anàlisi de risc d'incompliment dels objectius de la Directiva Marc de l'Aigua a Catalunya (conques intra i intercomunitàries). Aigües costaneres i de transició. Generalitat de Catalunya. Departament de Medi Ambient i Habitatge.
- Alongi, G., Catra, M., Cormaci, M., Furnari, G., Serio, D., 2004. Spring marine vegetation on rocky substrata of Pantelleria island (the Straits of Sicily, Italy). Nova Hedwigia 79, 447–478.
- Arévalo, R., Pinedo, S., Ballesteros, E., in press. Changes in the composition and structure of Mediterranean rocky-shore communities following a gradient of nutrient enrichment: descriptive study and test of proposed methods to assess water quality regarding macroalgae. Marine Pollution Bulletin, doi:10.1016/j.marpolbul.2006.08.023.
- Arnoux, A., Bellan-Santini, D., 1972. Relations entre la pollution du secteur de Cortiou par les détergents anioniques et les modifications des peuplements de *Cystoseira stricta*. Tethys 4, 583–586.
- Ballesteros, E., 1989. Production of seaweeds in Northwestern Mediterranean marine communities: its relation with environmental factors. Scientia Marina 53, 357–364.

- Ballesteros, E., 1991. Structure and dynamics of North-Western Mediterranean marine communities: a conceptual model. Oecologia Aquatica 10, 223–242.
- Ballesteros, E., 1992. Els vegetals i la zonació litoral: espècies, comunitats i factors que influeixen en la seva distribució. Arxius Secció Ciències I.E.C. 101, 1–616.
- Ballesteros, E., Pérez, M., Zabala, M., 1984. Aproximación al conocimiento de las comunidades algales de la zona infralitoral superior en la costa catalana. Collectanea Botanica 15, 69–100.
- Bellan, G., Bellan-Santini, D., 1972. Influence de la pollution sur les peuplements marins de la région de Marseille. In: Ruivo M. (Ed.) Marine Pollution and Sea Life, Fishing News Ltd. Survey, pp. 396– 401.
- Bellan-Santini, D., 1968. Influence de la pollution sur les peuplements benthiques. Revue International d'Oceanographie Méditerranéenne 10, 27–53.
- Belsher, T., 1977. Analyse des répercusions de pollutions urbaines sur les macrophytobenthos de Méditerranée (Marseille, Port-Vendres, Port-Cros). Thèse Doctorat 3° cycle, Université d'Aix-Marseille II, 287 pp.
- Belsher, T., Boudouresque, C.F., 1976. L'impact de la pollution sur la fraction algale des peuplements benthiques de Méditerranée. Atti Tavola Rotonda Internazionale "La Biologia marina per la difesa e per la produttività del mare", Livorno 1974, pp. 215–260.
- Bianconi, H., Boudouresque, C.F., Meinesz, A., Di-Santo, F., 1987. Cartographie de la répartition de *Lithophyllum lichenoides* (Rhodophyta) dans la réserve naturelle de Scandola (côte occidentale de la Corse, Méditerranée). Travaux Scientifiques Parc Naturel Régional et Reserves Naturelles Corse 13, 39–63.
- Borja, A., Franco, J., Pérez, V., 2000. A marine biotic index to establish the ecological quality of soft-bottom benthos within European estuarine and coastal environments. Marine Pollution Bulletin 40, 1100–1114.
- Borja, A., Franco, J., Valencia, V., Bald, J., Muxika, I., Belzunce, M.J., Solaun, O., 2004. Implementation of the European Water Framework Directive from the Basque Country (northern Spain): a methodological approach. Marine Pollution Bulletin 48, 209–218.
- Borowitzka, M.A., 1972. Intertidal algal species diversity and the effect of pollution. Australian Journal of Marine and Freshwater Research 23, 73–84.
- Boudouresque, C.F., 1985. Groupes écologiques d'algues marines et phytocenoses benthiques en Méditerranée nord-occidentale: une revue. Giornale Botanico Italiano 118 (suppl. 2), 7–42.
- Chryssovergis, F., Panayotidis, P., 1995. Évolution des peuplements macrophytobenthiques le long d'un gradient d'eutrophisation (Golfe de Maliakos, Mer Égée, Grèce). Oceanologica Acta 18, 649– 658.
- Clarke, K.R., Warwick, R.M., 1994. Change in marine communities: an approach to statistical analysis and interpretation. Plymouth, Plymouth Marine Laboratory.
- Cormaci, M., Furnari, G., 1991. Phytobenthic communities as monitor of the environmental conditions of the Brindisi coastline. Oebalia 17 (suppl.), 177–198.
- Cormaci, M., Furnari, G., Giaccone, G., Colonna, P., Mannino, A.M., 1985. Metodo sinecologico per la valutazione degli aporti inquinanti nella rada di Augusta (Siracusa). Bollettino Accademia Gioenia Scienze Naturalli 18, 829–850.
- Cottalorda, J.M., Meinesz, A., Thibaut, T., Chiaverini, D., 2004. Représentation cartographique de l'abondance de quelques algues et invertébrés sur le littoral des îlots du Rascas et de la Gabinière (Parc National de Port-Cros, Var, France). Scientific Reports of Port-Cros National Park 20, pp. 195–209.
- Dauer, D.M., 1993. Biological criteria, environmental health and estuarine macrobenthic community structure. Marine Pollution Bulletin 26, 249–257.
- Díez, I., Secilla, A., Santolaria, A., Gorostiaga, J.M., 1999. Phytobenthic intertidal community structure along an environmental pollution gradient. Marine Pollution Bulletin 38, 463–472.

- Fairweather, P.G., 1990. Sewage and the biota on seashores: assessment of impact in relation to natural variability. Environmental Monitoring and Assessment 14, 197–210.
- Giaccone, G., 1991. The algae in the management and treatment of wastewater disposal. Oebalia 17 (suppl.), 121–130.
- Giaccone, G., Catra, M., 2004. Rassegna sugli indici di valutazione ambientale con macroalghe per definire lo stato ecologico delle acque costiere del Mediterraneo (Direttiva 2000/60/CE). Biologia Marina Mediterranea 11 (1), 57–67.
- Golubic, S., 1970. Effect of organic pollution on benthic communities. Marine Pollution Bulletin 1, 56–57.
- Gorostiaga, J.M., Díez, I., 1996. Changes in the sublittoral benthic marine macroalgae in the polluted area of Abra de Bilbao and proximal coast (northern Spain). Marine Ecology Progress Series 130, 157–167.
- Grall, J., Glémarec, M., 1997. Using biotic indices to estimate macrobenthic community perturbations in the Bay of Brest. Estuarine Coastal and Shelf Science 44 (Suppl. A), 43–53.
- Levine, H.G., 1984. The use of seaweeds for monitoring coastal waters. In: Shubert, E. (Ed.), Algae as Ecological Indicators. Academic Press, London, pp. 189–210.
- Littler, M.M., Murray, S.N., 1975. Impact of sewage on the distribution, abundance and community structure of rocky intertidal macroorganisms. Marine Biology 30, 277–291.
- López Gappa, J., Tablado, A., Magaldi, N.H., 1993. Seasonal changes in an intertidal community affected by sewage pollution. Environmental Pollution 82, 157–165.
- Majeed, S.A., 1987. Organic matter and biotic indices on the beaches of North Britanny. Marine Pollution Bulletin 18, 490–495.
- Mangialajo, L., 2005. Lo studio dei popolamenti delle scogliere superficiali nella gestione della fascia costiera (Programma Afrodite e Progetto *Cystoseira*). Dottorato di Ricerca in Scienze del Mare, XVII ciclo. Università degli Studi di Genova.
- Mangialajo, L., Cattaneo-Vieti, R., Chiantore, M., Meinesz, A., De Vaugelas, J., Barberis, G., 2003. Superficial algae as environmental quality indicators: application of a GIS to the Portofino Promontory park. Biologia Marina Mediterranea 10, 574–576.
- Meinesz, A., De Vaugelas, J., Chiaverini, D., Bialecki, K., Cottalorda, J.M., Komatsu, T., Molenaar, H., 1999. Répresentation cartographique de l'abondance de quelques algues et invertébrés du littoral de la réserve naturelle de Scandola (Corse). Laboratoire Environnement Marin Littoral, U.N.S.A. 69 pp.
- Meinesz, A., Cottalorda, J. Chiaverini, D., De Vaugelas, J., 2001. Répresentation cartographique de l'abondance de quelques algues et invertébrés du littoral de l'îlot Bagaud (Parc National de Port-Cros). Scientific Reports Port-Cros National Park 18, pp. 123–141.
- Munda, I., 1974. Changes and succession in the benthic algal associations of slightly polluted habitats. Revue Internationalle Oceanographie Méditerranéenne 24, 37–52.
- Murray, S.N., Littler, M.M., 1978. Patterns of algal succession in a perturbated marine intertidal community. Journal of Phycology 14, 506–512.
- Orfanidis, S., Panayotidis, P., Stamatis, N., 2001. Ecological evaluation of transitional and coastal waters: a marine benthic macrophytes-based model. Mediterranean Marine Science 2/2, 45–65.
- Panayotidis, P., Feretopoulou, J., Montesanto, B., 1999. Benthic vegetation as an ecological quality descriptor in an Eastern Mediterranean coastal area (Kalloni Bay, Aegean Sea, Greece). Estuarine Coastal and Shelf Science 48, 205–214.

- Pearson, T.H., Rosenberg, R., 1978. Macrobenthic succession in relation to organic enrichment and pollution of the marine environment. Oceanography and Marine Biology: An Annual Review 16, 229–311.
- Pinedo, S., García, M., Satta, M.P., de Torres, M., Ballesteros, E., in press. Rocky-shore communities as indicators of water quality: a case study from the northwestern Mediterranean. Marine Pollution Bulletin, doi:10.1016/j.marpolbul.2006.08.044.
- Rodríguez-Prieto, C., Polo, L., 1996. Effects of sewage pollution in the structure and dynamics of the community of *Cystoseira mediterranea* (Fucales, Phaeophyceae). Scientia Marina 60, 253–263.
- Rodríguez-Prieto, C., Sala, E., Clavell, A., Polo, L., 1997. Composición y estructura de las comunidades de algas bentónicas de ambientes portuarios: el puerto de Blanes. Collectanea Botanica 23, 29–40.
- Ros, J.D., Cardell, M.J., 1991. Effect on benthic communities of a major input of organic matter and other pollutants (coast off Barcelona, western Mediterranean). Environmental Toxicology and Chemistry 31–32, 441–450.
- Rosenberg, R., Blomqvist, M., Nilsson, H.C., Cederwall, H., Dimming, A., 2004. Marine quality assessment by use of benthic speciesabundance distributions: a proposed new protocol within the European Union Water Framework Directive. Marine Pollution Bulletin 49, 728–739.
- Rygg, B., 1985. Distribution of species along pollution-induced diversity gradients in benthic communities in Norwegian fjords. Marine Pollution Bulletin 16, 469–474.
- Sala, E., Boudouresque, C.F., Harmelin-Vivien, M., 1998. Fishing, trophic cascades, and the structure of algal assemblages: evaluation of an old but untested paradigm. Oikos 82, 425–439.
- Serio, D., Alongi, G., Catra, M., Cormaci, M., Furnari, G., 2006. Changes in the benthic algal flora of Linosa island (Straits of Sicily, Mediterranean Sea). Botanica Marina 49, 135–144.
- Simboura, N., Zenetos, A., 2002. Benthic indicators to use in ecological quality classification of Mediterranean soft bottom marine ecosystems including a new biotic index. Mediterranean Marine Science 3, 77–111.
- Soltan, D., 2001. Étude de l'incidence de rejets urbains sur les peuplements superficiels de macroalgues de Méditerranée nord-occidentales. Thèse Doctorat. Université de la Mediterranée-Centre d'Océanologie de Marseille. 157 pp.
- Soltan, D., Verlaque, M., Boudouresque, C.F., Francour, P., 2001. Changes in macroalgal communities in the vicinity of the Mediterranean sewage outfall after the setting up of a treatment plant. Marine Pollution Bulletin 42, 59–70.
- Terlizzi, A., Fraschetti, S., Guidetti, P., Boero, F., 2002. The effects of sewage discharge on shallow hard substrate sessile assemblages. Marine Pollution Bulletin 44, 544–550.
- Thibaut, T., Pinedo, S., Torras, X., Ballesteros, E., 2005. Long-term decline of the populations of Fucales (*Cystoseira* spp. and *Sargassum* spp.) in the Albères coast (France, Northwestern Mediterranean). Marine Pollution Bulletin 50, 1472–1489.
- Tunesi, L., 2004. Indicatori biologici nel quadro della Direttiva 2000/60/ CE: il macrobenthos di substrato duro. Biologia Marina Mediterranea 11 (1), 101–107.
- Vincent, C., Heinrich, H., Edwards, A., Nygaard, K., Haythornthwaite, J., 2002. Guidance on typology, reference conditions and classification systems for transitional and coastal waters. CIS Working Group 2.4 (COAST), Common Implementation Strategy of the Water Framework Directive, European Commission, 119 pp.